

#### 8 CP Zones

Comprising mainly extensively farmed uplands.

Based on protected areas (SAC/SPA), non-designated areas of importance and priority water catchments.

ACRES Donegal

**ACRES Breifne** 

**ACRES West Connacht** 

**ACRES West Connacht** 

**ACRES Burren Aran** 

**ACRES Munster South Connacht** 

ACRES Kerry West Cork

ACRES Leinster

**ACRES** 



# LOCALLY LED SCHEME

CP zone divided into 3 sub-regions:

Aran Islands, Clare Burren, South Galway





LOCAL CP TEAM

#### **CARRON OFFICE**

065 7089000

info@acresburrenaran.ie

#### **PROJECT MANAGER**

Dr. Joanne O'Connell

Scheme is organised by a local team at the local level.

Contact the local office and team with queries.

Primary contact – your farm Advisor.

#### **CLARE BURREN**

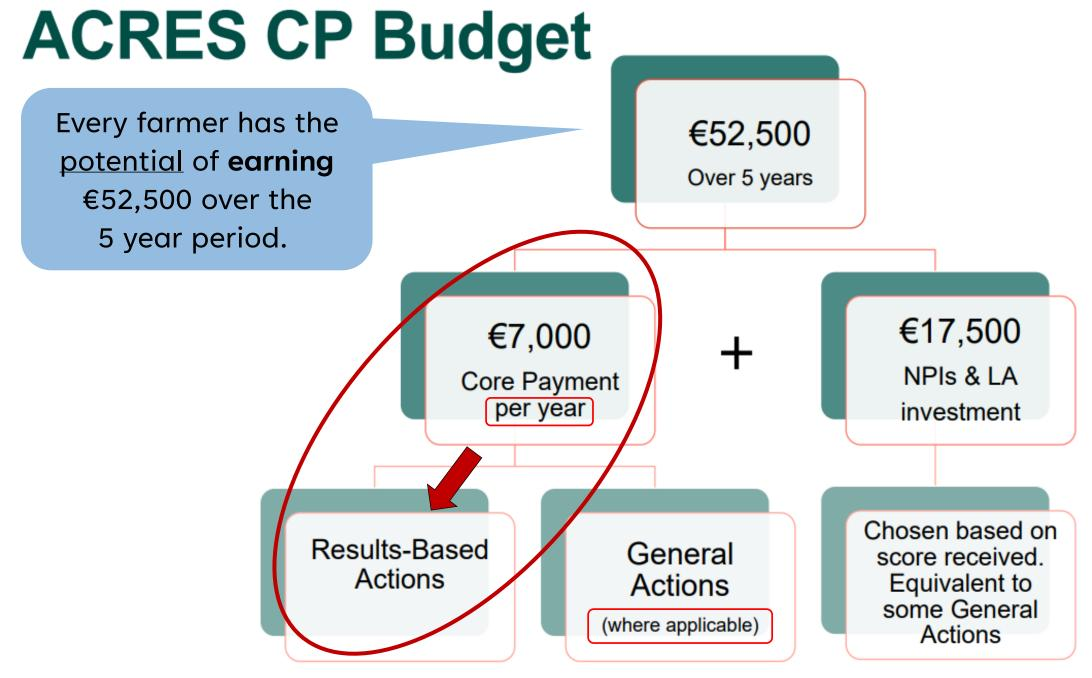
Neal Jeuken 085 1483134

#### **SOUTH GALWAY**

Donal Hogan 085 1414073

#### **ARAN ISLANDS**

Patrick McGurn



# RESULTS-BASED APPROACH



FREEDOM TO FARM

Moves away from flat-rate payments for prescriptive management



PAYMENTS FOR WHAT YOU DELIVER

Payments linked to habitat quality, with up to €400ha earnable



MARKET FOR BIODIVERSITY

Puts value on farm biodiversity, water quality & climate benefits



SCORING INCENTIVE

Higher score, higher payment; fairer & better value for money

#### ADDITIONAL PAYMENTS FOR ADDITIONAL FARMLAND PRODUCTS



# THE CORE "€7,000" PAYMENT

Results-Based Payment Rates (Private land)								
Field Score	10	9	8	7	6	5	4	<4
Payment Rate (ha)	€400	€350	€300	€250	€205	€175	€150	0

Reduced Rate (ha) for OFS ( <b>Organics</b> )	€150	€100	€50	Scores <7 are covered by the €250 OFS flat rate
---	------	------	-----	---

Commonage Rates								
Field Score	10	9	8	7	6	5	4	<4
Payment Rate (ha)	€220	€180	€145	€115	€90	€70	€60	€50 (participation pay)

Commonage <10ha	€120/ha flat rate payment (with Commonage Farm Plan)

# FIELD SCORING

All fields are due to be scored by your Farm Advisor in the 1st, 3rd and 5th years of the scheme

Declaration in years 2 and 4 stating scores are the same as previous year

What do the scorecards look for?

<b>ACRES</b>	SCORECARD	Field number: Business ID:	Surveyor: Survey date:
Dominant grassland ty Wet grassland Dr		oil type: ineral soil Peat soil	Total Score: (A+B) /100
A Ecological inte	grity		Total score A (sum of A1 to A6)  /90
A1 What is the numbe the field? Tick all positive Note all positive indicators	e indicators present be	elow.	Low: 0-4 0 High: 9-12 20 Medium: 5-8 10 Very high: 13+ 25
Positive indicators: (tick those present)  Bedstraws & Stitchworts Bird's-foot-trefoil Carline thistle  CAPTION Are the	Louseworts (Common & Marsh)	Scabious (Devil's bit	Sphagnum & Branched mosses  Tormentil (Common & English)  Umbels large (and/or Common Valerian, Common hogweed)  Umbels small (Pignut, Yarrow, Wild carrot)  OWERS present?
Fd Heathers Kidney vetch Knapweeds Lady's mantle	Marsh thistle Meadowsweet Meadow thistle Mints (all)	Sorrel (Common & Sheep's) Small rushes (Spike, Woodrushes, Heath)	Yellow Composites (Cat's ear, Hawkweeds, Hawkbits & Goat's beard - not Dandelion) Yellow Flag Iris Yellow rattle (Hay rattle)
	s the proportion of the field to	aken up by all positive indicators p	resent.
the cover of all positive indicators (listed above) throughout the entire field?	None present or you can take  Are these was a sign. You encounter multiple	e several steps without encountering vildflowers co	ommon? 10 20 every step taken (and in between steps). 25
the cover of all positive indicators (listed above) throughout the entire field?	Are these vight: You encounter multiple ned cover of negative in high >25%: Occurring in	e several steps without encountering vildflowers considered a different positive indicators with a sindicators/weeds throughout the several steps without encountering without the several steps without encountering without encounter	pmmon?  20 svery step taken (and in between steps).  25 sut the plot? (tick if present)  ighout the field. Very visible in the sward.  20 sly wishle in the sward.
the cover of all positive indicators (listed above) throughout the entire field?  A3 What is the combin Docks (NOT small sorrels) Thistles (Creeping & spear) Perennial Rye-grass Ragwort Nettles  A4 Vegetation Structur assessment); OR, if grass	Are these voigh: You encounter multiple ned cover of negative in High >25%: Occurring in Are the loveran cover should be residual.	e several steps without encountering vildflowers control of the co	property of the plot? (tick if present)  aghout the plot? (tick if present)  aghout the field. Very visible in the sward.  all visible in the sward.  by Where present,  controlled in the sward.  contr
the cover of all positive indicators (listed above) throughout the entire field?  A3 What is the combin Docks (NOT small sourels) Thisties (Creeping & spear) Perennial Rye-grass Ragwort Nettles  A4 Vegetation Structur assessment); OR, if grass A4(a) What is the vegrasslands which are Prover-grazed: Sward short the variation in height of positive Moderate (ov	Are these validh: You encounter multiple med cover of negative in the cover should be less of the cover of negative in th	vildflowers co e different positive indicators with or indicators/weeds throughout dense patches or abundant den	pmmon?  20 every step taken (and in between steps).  25 every step taken (and in between steps).  25 every step taken (and in between steps).  26 every step taken (and in between steps).  27 every step taken (and in between steps).  28 every step taken (and in between steps).  29 every step taken (and in between steps).  20 every step taken (and in between steps).  25 every step taken (and in between steps).  26 every step taken (and in between steps).  27 every step taken (and in between steps).  28 every step taken (and in between steps).  29 every step taken (and in between steps).  29 every step taken (and in between steps).  20 every step taken (and in between steps).  25 every step taken (and in between steps).  25 every step taken (and in between steps).  26 every step taken (and in between steps).  27 every step taken (and in between steps).  29 every step taken (and in between steps).  20 every step taken (and in between steps).  21 every step taken (and in between steps).  25 every step taken (and in between steps).  25 every step taken (and in between steps).  26 every step taken (and in between steps).  27 every step taken (and in between steps).  27 every step taken (and in between steps).  28 every step taken (and in between steps).  29 every step taken (and in between steps).  29 every step taken (and in between steps).  20 every step taken (and in between steps).  20 every step taken (and in between steps).  20 every step
the cover of all positive indicators (listed above) throughout the entire field?  A3 What is the combin Docks (NOT small somels) Thistles (Creeping & spear) Perennial Rye-grass Ragwort Nettles  A4 Vegetation Structu assessment); OR, if grass A4(a) What is the vegrasslands which are PF Over-grazed: Sward short the variation in height of meaning the structure of	Are these validh: You encounter multiple and cover of negative in the cover of nearly in the cover of negative in the cover of negative in the cov	e several steps without encountering vildflowers control of the strain o	pmmon?  20 every step taken (and in between steps).  25 every step taken (and in between steps).  25 every step taken (and in between steps).  26 every step taken (and in between steps).  27 every step taken (and in between steps).  28 every step taken (and in between steps).  29 every step taken (and in between steps).  20 every step taken (and in between steps).  25 every step taken (and in between steps).  26 every step taken (and in between steps).  27 every step taken (and in between steps).  28 every step taken (and in between steps).  29 every step taken (and in between steps).  29 every step taken (and in between steps).  20 every step taken (and in between steps).  25 every step taken (and in between steps).  25 every step taken (and in between steps).  26 every step taken (and in between steps).  27 every step taken (and in between steps).  29 every step taken (and in between steps).  20 every step taken (and in between steps).  21 every step taken (and in between steps).  25 every step taken (and in between steps).  25 every step taken (and in between steps).  26 every step taken (and in between steps).  27 every step taken (and in between steps).  27 every step taken (and in between steps).  28 every step taken (and in between steps).  29 every step taken (and in between steps).  29 every step taken (and in between steps).  20 every step taken (and in between steps).  20 every step taken (and in between steps).  20 every step

grazed grassland	y suitability arily	A6 Field bounda Assess the quality WORST 30m of fie	of the	<b>Poor:</b> Wire fence soundary present	only or very poor qu t. boundary	0
Numerous patches (at least quarter of the field) or majority of field with Devil's Bit Scabious?	Hov	ware the f	ield bou	undarie		10
Is the Devil's Bit Scabiou present from ankle to knee height throughout?		boundary in this field?	Earth bank [] Drainage ditch [	Stonewall Wire fence	Earth bank Drainage ditch	Stonewall
B Threats & pr	essures				Total score B (sum of B1 to B6)	/10
B1 Is there any evi					32 What is the l	evel of <b>risk</b>
High: Damage occurrin	g across a large ar	ea (≥21%) or of a serious n	ature if confined.	20	Risks	to
Moderate A no.	, dama	aina activ	itiosa	a a	ir	Н
	dama	ging activ	illes:	- fi	wate	er
Low: Damage occurring		ea (≤5%) or of a minor natu	re if confined.	-10 c	quali	tv?
None: No damaging ac				0 7	h quarr	n me
		lamage & describe in co			ssessment (see gui	idance).
Damage from supple Damage to archaeol			dary damage oval of mature scri	ıb/trees	High: -25	Low: -5
Inappropriate herbic			r (please specify):		Moderate: -15	None: 0
B3 What is the ext	ent of bare so	il & erosion?	ų,,,,,,,			
points. Bare soil		e excessive	e areas	of bar	e soil?	-10
points. Bare soil caused by occasional vel	nicle/tractor access	s may be present. gular stock paths, 'pinch' p	oints & small cong	regation areas. N	lo soil loss.	10
points. Bare soil caused by occasional vel  Low: Bare soil more or le  B4 What is the cov	nicle/tractor access	s may be present.	oints & small cong	regation areas. N	lo soil loss.  cies: (tick if preser	10
points. Bare soil caused by occasional vell Low: Bare soil more or le B4 What is the cov. High: Abundant. Some	nicle/tractor access ess restricted to re	s may be present. gular stock paths, 'pinch' p	Non-native	regation areas. N	lo soil loss.  cies: (tick if preser	10
points. Bare soil caused by occasional vel Low: Bare soil more or le B4 What is the cov. High: Abundant. Some Moderate: Frequent. S	nicle/tractor access ess restricted to re	s may be present. gular stock paths, 'pinch' p	Non-native	regation areas. N	lo soil loss.  cies: (tick if preser	10 d
points. Bare soil caused by occasional vel Low: Bare soil more or le B4 What is the cov High: Abundant. Some Moderate: Frequent. Si Low: Scattered. Plants m	ess restricted to rever of non-nation	s may be present. gular stock paths, 'pinch' p we invasive species? non-native	Non-native	regation areas. Note invasive spendron Tile	lo soil loss.  cies: (tick if preser	10
points. Bare soil caused by occasional vel Low: Bare soil more or le B4 What is the cou- High: Abundant. Some Moderate: Frequent. St. Low: Scattered. Plants in None: No non-native in	ess restricted to re- rer of non-nation  Any r	s may be present. gular stock paths, 'pinch' p we invasive species? non-native	Non-native Rhodode	regation areas. Note invasive spendron Tile	io soil loss.  cies: (tick if preser Himalavan balsam wee	10
points Bare soil caused by occasional vel Low: Bare soil more or le B4 What is the cou-High: Abundant Some Moderate: Frequent S Low: Scattered. Plants m None: No non-native in B5 What is the ext	er of non-national Any reasive species pre-	s may be present. gular stock paths, 'pinch' p ve invasive species?  non-native sent. 0 ng immature scrub?	Non-native Rhodode  invasi	invasive spendron	cies: (tick if preser Himalayan balsam wee yssu Other (please specify	10  d ckle 2502 888   press
points Bare soil caused by occasional vel Low: Bare soil more or le B4 What is the cov. High: Abundant. Some Moderate: Frequent. S. Low: Scattered. Plants m. None: No non-native in B5 What is the ext. (This can be brambles, seedlings, scrub and	er of non-national Any reasive species pre-	s may be present. gular stock paths, 'pinch' p we invasive species? non-native	Non-native Rhodode  invasi	invasive spendron	cies: (tick if preser Himalayan balsam wee cies? other (please specify	10  d ckle 2502 888   press
points. Bare soil caused by occasional vel Low: Bare soil more or least the country of the count	Any r  vasive species pre- ent of spreadil  High: >25% of	s may be present. gular stock paths, 'pinch' p ve invasive species?  non-native sent. 0 ng immature scrub?	Non-native Rhodode  invasi Giant Hog	regation areas. N invasive spe ndron	cies: (tick if preser Himalavan balsam wee sysur Other (please specify	10 d ckle 202 202 202 t Field 20
points. Bare soil caused by occasional vel Low: Bare soil more or least the country of the count	Any r  vasive species present of spreading  High: >25% of  Is there  Low: Small pat	s may be present. gular stock paths, 'pinch' p we invasive species?  non-native sent.  o ng immature scrub? the field has immature scru	Non-native Non-native Rhodode INVASI Glant Hog ub cover, some we	regation areas. N invasive spe dron	cies: (tick if preser Himalavan balsam wee sysur Other (please specify blings may be presen to crub?	10  d ckle /procoss puly:
points. Bare soil caused by occasional vet Low: Bare soil more or least the coverage of the co	Any r  vasive species present of spreading  High: >25% of  Low: Small patcover of less that	s may be present. gular stock paths, 'pinch' p we invasive species?  non-native sent.  o ng immature scrub? the field has immature scrub ches of immature scrub or	Non-native Invasi Invas	regation areas. N invasive speeddron	cies: (tick if preser Himalavan balsam wee ysur Other (please specif) slings may be presen to crub? 25	10  d ckle ckle -20 cspalses gas palses of ck10  0 0 000
points. Bare soil caused by occasional vel Low: Bare soil more or least the coverage of the co	Any r  vasive species pretent of spreading  High: >25% of  Is ther  Low: Small patcover of less that  High: Very den	gular stock paths, 'pinch' pove invasive species?  non-native sent.  ong immature scrub? the field has immature scrub ches of immature scrub or in 10%. Grass growth easily se stands of bracken cover	Non-native Rhodode INVASI Giant Hog  b cover, some well CONTRODO Individual seedling seen underneath ing over half or mo	regation areas N invasive spe ndron	cies: (tick if preser Himalayan balsam wee your Cies? your Other (please specify Slings may be presen to Crub? 25 crub? 25 crub? 25 crub? 25 crub? 25 crub? 25 crub? 26 crub? 26 crub? 27 crub with overall crup closed canop	10 (at) (bt) (d (atkle / 20); (b) (atkle / 20); (c) (atkle / 20) (c) (c) (c) (c) (c) (c) (c) (c) (c) (c
points. Bare soil caused by occasional vel Low: Bare soil more or least the country of the count	Any r  vasive species pretent of spreading  High: >25% of  Is ther  Low: Small patcover of less that  High: Very den	s may be present. gular stock paths, 'pinch' p we invasive species?  non-native sent.  o mg immature scrub? the field has immature scru 'Ce (a lot of) e ches of immature scrub or in 10%. Grass growth easily	Non-native Rhodode INVASI Giant Hog  b cover, some well CONTRODO Individual seedling seen underneath ing over half or mo	regation areas N invasive spe ndron	cies: (tick if preser Himalayan balsam wee your Cies? your Other (please specify Slings may be presen to Crub? 25 crub? 25 crub? 25 crub? 25 crub? 25 crub? 25 crub? 26 crub? 26 crub? 27 crub with overall crup closed canop	10 bt) d ckle //: 20 5/65 8/65 2002 9/65 8/65 2002 9/65 8/65 8/65 8/65 8/65 8/65 8/65 8/65 8
points. Bare soil caused by occasional vet Low: Bare soil more or least the coverage of the co	Any r  vasive species pre- ent of spreadin  High: >25% of  Is ther  Low: Small pat cover of less tha  High: Very den	gular stock paths, 'pinch' p  we invasive species?  non-native  sent 0  ng immature scrub?  the field has immature scru  "e (a lot of) 6  ches of immature scrub or in 10%. Grass growth easily se stands of bracken cover	Non-native Invasive I	regation areas. No invasive spendron III  /e specified III  Lestablished sape III  ching so immature so the scrub. III  see brace III  see br	cies: (tick if preser Himalavan balsam wee sysur Other (please specify crub? 25)  crub? 25  crub? 25  crub? 26  crub? 27  consider establishing a	10  d ckle v):  t Field ck20 ck10 seg part of the ckle y):  0 py -10 seg part of the ckle yy20 concord part of the ckle yy10 seg part of the ckle yy.
points. Bare soil caused by occasional vel Low: Bare soil more or least the country of the count	Any r  vasive species pretent of spreading  High: >25% of  Is ther  Low: Small patcover of less that  High: Very den  Are th	gular stock paths, 'pinch' pove invasive species?  non-native sent.  ong immature scrub? the field has immature scrub or in 10%. Grass growth easily se stands of bracken cover	Non-native Non-native Rhodode invasi Giant Hog ub cover, some we encroace individual seedling seen underneath ing over half or mo	regation areas. No invasive speed dron I lestablished sapellestablished sapellestabl	cies: (tick if preser Himalavan balsam wee sysum other (please specify crub? 2: crub? 2: consider establishing a field boundaries - edu	10  tt)  d ckle  tt. Field ck.  -20 ck.  -10 vy.  -20 cyclose or cyclose y c
points. Bare soil caused by occasional vet Low: Bare soil more or least the coverage of the co	Any r  vasive species prevent of spreading to year of less that High: Very dental to year of this high and spread of invasive species that the surrections of the sur	gular stock paths, 'pinch' p  ve invasive species?  non-native  sent. 0  ng immature scrub?  the field has immature scru  ches of immature scrub or  in 10%. Grass growth easily  se stands of bracken cover  nere areas  quality Consider using  impede the flo  lutions. Use stock to graching Unprove stock    Unimprove stock in graching Unprove stock   Unimprove stock in graching Unimprove Unimprove	Non-native Invasive I	regation areas N invasive speed	cies: (tick if preser Himalayan balsam wee ysu other (please specif) crub?  2: crub?  crub?  consider establishing a Field boundaries - redu	10  tt)  d  ckle  210  250  250  250  250  250  250  250

# **ECOLOGICAL INTEGRITY**

Does the field **retain native** wildflowers?

&

Does the grazing (or mowing) regime still allow at least some of these to flower?





Plant Identification





# THREATS & PRESSURES

Are there **problem plants** and any **problem activities** impacting the fields condition?

Are there <u>risks to</u> <u>water quality</u>?









Scorecards	What does well	Total Area	% of CP Area	No. of Fields
Grassland	Fields with lots of wildflowers, lighter grazing	27,002 ha	50%	10,758
Winterage	Good winter grazing, low scrub, no silage feeding	19,927 ha	37%	1,446
Rough Grazing	Wildflowers, with tussocks, rushes and scrub cover	4,755 ha	9%	1,456
Scrub/Woodland	Tree and scrub species with minimal disturbance	1,844 ha	3.4%	603
Peatland	High water table, few drains, no non-natives	523 ha	1%	69
Coastal	Sensitive grazing, minimal disturbance	159 ha	<1%	89
Others	Chough, Breeding Wader	152 ha	<1%	40

#### Generally, the scorecards reward:

- Less intensive management (less inputs)
- Lighter grazing during flowering period
- Minimal bare soil and disturbance
- Good-quality field boundaries
- Good water quality



**'Scorecard Summary Reports'** are <u>due</u> to be issued out to farmers by DAFM, and these should:

- Give a full **map overview** of all the scored fields
- List the scorecards and the field scores achieved
- List any management advice & possible NPIs (all optional)

#### For **HIGH scoring** fields:

- Aim to keep doing what you're doing.
- Discuss with your advisor any possible tweaks to increase further

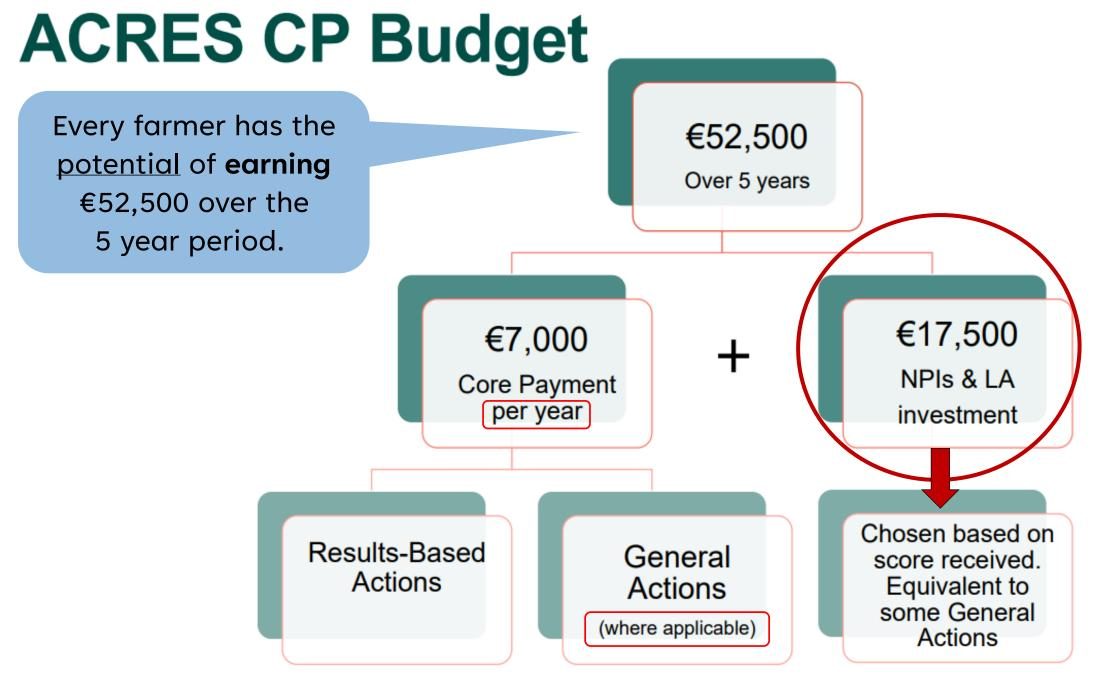
#### For **LOW scoring** fields:

- Are there certain management changes (grazing/mowing) that could help?
- Are there certain NPIs that could help address scorecard issues?

#### Also for LOW scoring fields:

 Any 'improved' fields will generally score low but these are needed for food production – perfectly fine!





## **NON-PRODUCTIVE INVESTMENTS**

#### Actions which...

- 1. Help increase the field scores
- 2. Enhance biodiversity on the farm
- 3. Generate additional farm income
- A NPI plan can be drawn up by the farmer & advisor once per year.
- NPIs must have clear benefits for biodiversity, water quality, climate and/or cultural heritage.
- All work plans are looked at by the CP team to sort out any permissions (NPWS, NMS, Forestry) and to ensure local objectives are being met, as part of the necessary 'screening' process.
- NPIs are only approved from the date of issue of the NPI-AWP Approval Letter from the DAFM.
- TAMS remains available for farm modernisation actions.

#### FIELD INFRASTRUCTURE NPIs

To be targeted for better **grazing** management

- Installation of Gate (€185) 8ft min\*
- Heritage Gate (€496) 4ft min\*
- Stone Wall Repair (€3/m internal or €1.50/m ext.)
- Fencing
  - Permanent Electric (€1.52/m)
  - Barbed Wire (€2.60/m)
  - Sheep Wire (€3.44/m)
- Solar Electric Fencer (€257/unit) 0.4 joule min\*

\*costings based on minimum spec/size

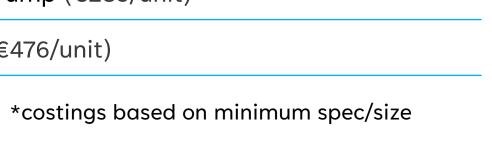




## **NPIs FOR WATER QUALITY**

To be targeted for water quality benefits

- Riparian Margin (€5.50/m); with Sheep Fencing (€13.93/m)
- Riparian Tree Planting (€13.93/tree) min 10 trees
- Rainwater Catcher (€716/unit)
- Solar Water Pump (€1852/unit)
- Water Storage Tank (€798/unit) 2500 litre min\*
- Water Trough (€290/unit) 70 gallon min\*
- Pasture Pump (€289/unit)
- Culvert (€476/unit)





#### **BURREN-ARAN CP ONLY NPIs**


To be targeted for the management of winterages and species-rich grassland fields

- Mobile Feed Troughs (winterage-only) (€59/unit)
- Feed Storage Bins\* (€175/unit) 1 cubic metre
- Winterage Track Repair (existing route) (€3/m)

Scrub Control (chainsaw) – areas & paths
 (€14,784ha – but proportional to cover and area)

\*costings based on minimum spec/size





#### **HABITAT MANAGEMENT NPIs**

- Bracken Control Strimming (€835ha)
- Bracken Control Mechanical (€242ha)

Conservation of Archaeological/Heritage Sites€133/monument

Field Margin 3m (€5.45m) - (non-CP fields only)






#### **HABITAT CREATION NPIs**

Creating and enhancing farm habitats for the long term

- Tree planting options:
  - **3 trees** (€31)
  - 160 trees 0.05ha (€1247)
  - 300 trees 0.09ha (€2302)
- Planting Traditional Orchard (€1302) 10 trees
- Planting New Hedgerows (€22/m)
- Hedge Rejuvenation (€18/m)





#### WILDLIFE SUPPORT NPIs

Actions to support declining and endangered wildlife

- Barn Owl / Kestrel Nest Box (€294)
- Bat Boxes (€56)
- Swift Boxes (€134)
- Rodenticide-Free Rodent Control (€272)
- Feed Storage Bin (€175)
- Winter Stubble (€119/ha)
- Wader Scrape (€256)
- Wild Bird Cover Strip 9m/w (€540 per 100m)



# NPI SCHEME LIMITS

Please refer to the available ACRES NPI Specification Document for more detail on all actions.

TIME SENSITIVE NPIs

NPI Action type	Scheme Limit (max payable)
Barn Owl/Kestrel Box	6 boxes
Bat Boxes	15 boxes (1 NPI point = 3 boxes)
Traditional Orchard	2 orchards
Rodenticide-free Rodent Control	6 units
Swift Boxes	9 boxes (1 NPI point = 3 boxes)
Swallow Boxes	12 boxes (1 NPI point = 3 boxes)
Wader Scrape	5 scrapes
Solar Electric Fencer Unit	6 units
Solar Pump	2 units
Water Storage Tank	4 units

#### **Table 1. Time Sensitive NPIs**

NPI	NPI AWP Approval Date - NPI delivered in the year of approval	NPI AWP Approval Date - NPI delivered in the year following approval	Deadline to withdraw NPI action
NPI Bracken Strimming	on or before 15 May	after 15 May	15th June
NPI Bracken Mechanical	on or before 15 May	after 15 May	15th June
NPI Wild Bird Cover Plot	on or before 15 May	after 15 May	30th June
NPI Wild Bird Cover Strip	on or before 15 May	after 15 May	30th June
NPI Winter Stubble	on or before 15 May	after 15 May	30th September

# LANDSCAPE ACTIONS

Large-scale/more complicated actions planned with the CP, contact the team directly or through farm advisor.

<u>Proposed</u> examples include (still under development):

- Invasive Species Control
- Machine Scrub Control
- Full Dry Stone Wall Rebuild
- Natural Spring Protection
- Wildlife Pond Creation
- Lesser Horseshoe Bat Roost
- Peatland Restoration Actions

- Anticipated application window is summer 2024





# **THANK YOU**

QUESTIONS

